Gorge Road West @ Dysart Road

Tuesday, February 21, 2017



The data presented here is for information purposes only and should not be considered authoritative for construction, geotechnical, engineering, navigational, legal, or other site-specific uses. The information shared is owned by the Transportation Division of the Engineering Department at the District of Saanich. Accuracy is not guaranteed.

Major Route: Gorge Road West

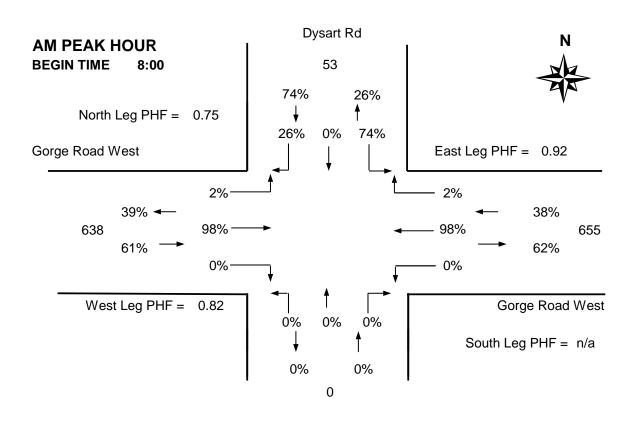
Minor Route: Dysart Road

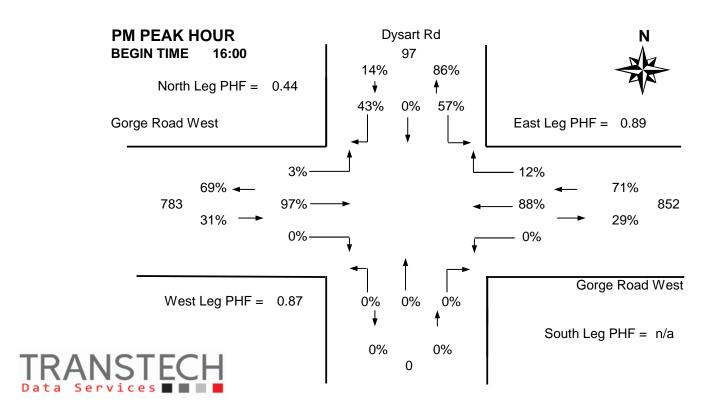
Date: Tuesday, February 21, 2017

Filename: Gorge Road West@Dysart-Feb21-2017.xls

Station #: TIN001079

Intersection Type: 3-leg north approach
East/West Route: Gorge Road West
Weather: Clear and dry





Major Route: Gorge Road West Station #: TIN001079

Minor Route: Dysart Road Date:

Tuesday, February 21, 2017

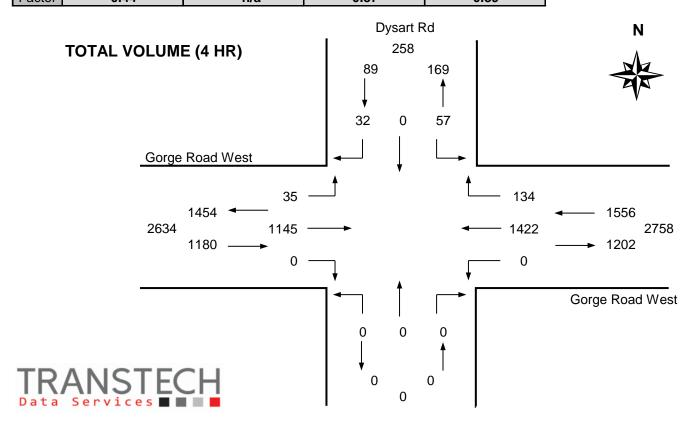
Filename: Gorge Road West@Dysart-Feb21-2017.xls **Intersection Type:**

3-leg north approach Gorge Road West East/West Route: Weather: Clear and dry

Comments:

Vehicle Data

Time	D	ysart R	₹d				Gorge	Road	West	Gorge	Road	West						
Period	Fr	om No	rth	Fro	om Sou	uth	Fr	om We	est	Fr	om Ea	st	15 Min	Hourly		Pedes	trians	;
Starting	Left	Thru	Right	Left	Thru	Right	Left	Thru	Right	Left	Thru	Right	Total	Total	N	S	W	Е
7:30	2		1				0	88			41	1	133	-	0		0	0
7:45	3		1				4	88			39	0	135	-	0		0	0
8:00	8		5				3	91			59	2	168 *	-	1		0	1
8:15	8		2				3	115			66	1	195 +	631	1		1	0
8:30	5		0				1	90			62	2	160 *	658	0		0	0
8:45	8		3				1	84			53	1	150 *	673	0		0	0
9:00	3		5				1	74			54	1	138	643	1		0	1
9:15	2		1				1	65			60	1	130	578	2		0	0
Total	39	0	18	0	0	0	14	695	0	0	434	9	1209	-	5	0	1	2
Pk Hr	29	0	10	0	0	0	8	380	0	0	240	6	673 *	-	2	0	1	1
Pk Hr	0.91	n/a	0.50	n/a	n/a	n/a	0.67	0.83	n/a	n/a	0.91	0.75	0.86	* = Pea	ak hou	ır		
Factor		0.75		n/a		0.82		0.92			+ = Peak 15 minutes							
15:30	2		3				2	53			126	10	196	-	1		0	0
15:45	1		1				2	52			114	15	185	-	1		0	0
16:00	1		0				1	66			158	13	239 +	-	0		0	0
16:15	4		4				2	43			129	20	202 *	822	1		0	0
16:30	2		1				0	71			122	20	216 *	842	1		0	0
16:45	1		1				5	58			122	22	209 *	866	2		0	0
17:00	0		2				6	47			104	12	171	798	3		1	0
17:15	7		2				3	60			113	13	198	794	2		0	0
Total	18	0	14	0	0	0	21	450	0	0	988	125	1616	-	11	0	1	0
Pk Hr	8	0	6	0	0	0	8	238	0	0	531	75	866 *	-	4	0	0	0
Pk Hr	0.50	n/a	0.38	n/a	n/a	n/a	0.40	0.84	n/a	n/a	0.84	0.85	0.91					
Factor		0.44			n/a			0.87			0.89			_				



Major Route: Gorge Road West

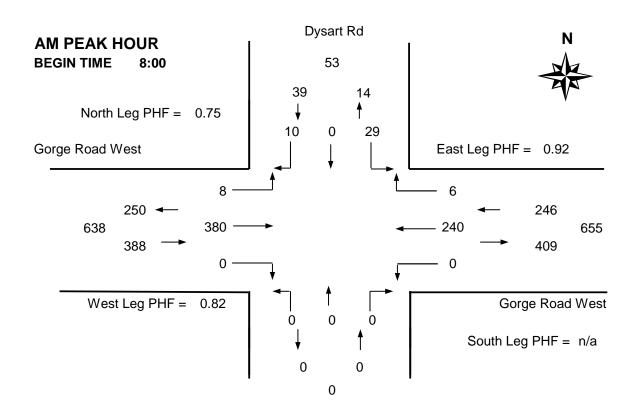
Minor Route: Dysart Road

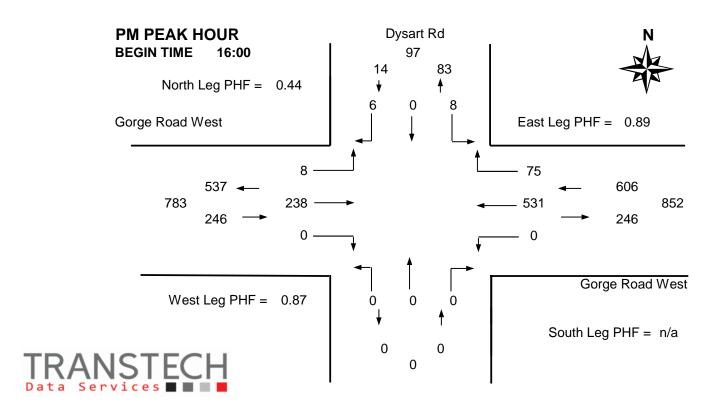
Date: Tuesday, February 21, 2017

Filename: Gorge Road West@Dysart-Feb21-2017.xls

Station #: TIN001079

Intersection Type: 3-leg north approach
East/West Route: Gorge Road West
Weather: Clear and dry





Major Route: Gorge Road West Station #:

Minor Route: Dysart Road

Tuesday, February 21, 2017 Date:

Gorge Road West@Dysart-Feb21-2017.xls Filename:

TIN001079

Intersection Type: 3-leg north approach Gorge Road West East/West Route: Clear and dry Weather:

Comments:

Bicycle Data

Time	Dysart Rd			Oysart Rd Gorge Road West Gorge Road W		West								
Period	From North			Fr	om Sou	uth	From West			Fi	rom Ea	st	15 Min	Hourly
Starting	Left	Thru	Right	Left	Thru	Right	Left	Thru	Right	Left	Thru	Right	Total	Total
7:30	0		0					4			0	0	4 +	-
7:45	0		0					4			0	0	4 *	-
8:00	0		0					0			0	0	0 *	-
8:15	0		0					2			0	0	2 *	10
8:30	0		0					2			0	0	2	8
8:45	0		0					1			0	0	1	5
9:00	0		0					0			0	0	0	5
9:15	0		0					0			0	0	0	3
Total	0	0	0	0	0	0	0	13	0	0	0	0	13	-
Pk Hr	0	0	0	0	0	0	0	10	0	0	0	0	10 *	-
15x4	0	0	0	0	0	0	0	16	0	0	0	0	16 +	-

15:30	0		2					0			2	0	4	-
15:45	0		0					0			0	0	0	-
16:00	0		0					0			3	1	4 *	-
16:15	0		0					0			2	0	2 *	10
16:30	1		0					2			1	0	4 *	10
16:45	0		0					2			5	0	7 +	17
17:00	0		0					0			1	0	1	14
17:15	0		0					0			2	0	2	14
Total	1	0	2	0	0	0	0	4	0	0	16	1	24	-
Pk Hr	1	0	0	0	0	0	0	4	0	0	11	1	17 *	-
15x4	4	0	0	0	0	0	0	8	0	0	20	0	32 +	-

ı															
- 1	⊿ Hr	1	Ω	2	\cap	\cap	\cap	\cap	17	\cap	\cap	16	1	37	74
	4 1 11		0	_	0	0	U	0	1 /	0	0	10		31	, , ,

